# 2017 GO BOND PROGRAM

City Council Introduction May 30, 2017

# Project Planning Timeline

2016	JUL	Develop public outreach process				
	AUG	Compile project ideas, develop surveys, etc.				
	SEP	Hold City Council briefings on public engagement process				
	ОСТ	Launch public outreach, website, surveys, hold Neighborhood Leader Training Workshop				
	NOV	Hold Neighborhood Meetings, prep for citywide workshops				
	DEC	Hold Neighborhood Meetings, City Council Workshop, draft project list				
	JAN	Hold Neighborhood Meetings, Citywide Workshops				
	FEB	Hold Neighborhood Meetings, Citywide Workshops				
2017	MAR	Compile survey data, develop project scoring criteria				
	APR	Finalize draft project list, City Council Workshop, Planning Commission Study Session				
	MAY	Bond Counsel review, finalize project list, Planning Commission Study Session, Planning Commission Recommendation, City Council Introduction				


# 2017 GO BOND PUBLIC OUTREACH PROCESS

PARTICIPATION AND SURVEY RESULTS

## **Public Input Methods**

84 groups

Over 6,400 people participated through the following:



signed in



## 4,415 Resident Surveys

1. How important is it for the next GO Bond to fund improvements in the following categories?

		Not Important		Somewhat Important		Most Important
a)	Police and Fire facilities, such as stations	1	2	3	4	5
b)	Police and fire equipment	1	2	3	4	5
c)	Public Transit Vehicles, Bus Stops, and Facilities	1	2	3	4	5
d)	Streets, Bridges, and Traffic Control	1	2	3	4	5
e)	Sidewalks, Trails, and Bicycle Infrastructure	1	2	3	4	5
f)	Drainage Control and Flood Prevention Infrastructure	1	2	3	4	5
g)	Parks and Recreation Facilities, such as recreation centers, aquatic & athletic facilities, walking trails, etc.	1	2	3	4	5
h)	Libraries	1	2	3	4	5
i)	Economic Development	1	2	3	4	5
j)	City Facilities, such as the Civic Center, City Hall maintenance, police and fire training center, etc.	1	2	3	4	5

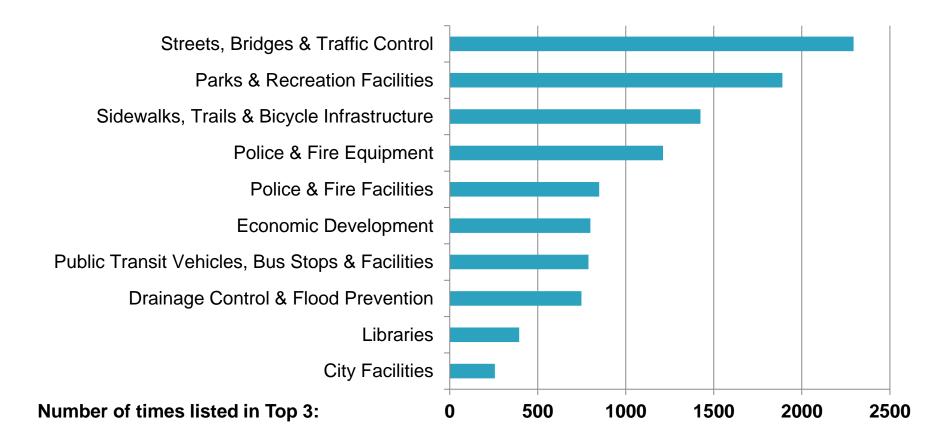
2. Of the categories you rated as "Most Important" in above, please rank the top 3 by writing the letter of the category listed in Question 1 next to the Priority below.

Priority 1
Priority 2
Priority 3

# Resident Survey **Top Priorities**

#### **Question**

"Of the categories you listed as 'Most Important' please rank your top 3 priorities."






### **Localized Neighborhood Input**

#### "Meetings to GO"

Partnered with Neighborhood Alliance and OU's Regional & City Planning graduate program

- Packet guides residents through survey
- Gathered input on specific projects and needs
- 1,318 neighborhood surveys submitted
- 84 neighborhoods and groups held meetings













## **Citywide Interactive Workshops**

- 8 workshops held during January & February
- Offered at different times, days and places so it's convenient for residents
- Staff available for one-onone interaction
- Surveys available
- App available to customize input




# Project Comments Submitted through Public Engagement Methods

		Count
Sidewalks		652
Resurfacing		518
Parks		450
Drainage		397
Enhancements		390
Traffic Control		388
Transit		198
Widening		93
Facilities		29
Bridges		5
Economic Development		1
	Total	3121

## **Prioritization System**

- Number of projects exceed capacity to fund; needed system to assess priorities
- Entered all projects in GIS (mapping system) and Construction Management System (database)
- Developed methodology to rank projects within each Bond proposition
- Applied empirical data, planokc criteria, public input





#### **CHAPTER 3**

#### Infrastructure & Investment

### **Capital Improvements Planning**

STEP 1: Need for Improvement

Based on analysis of infrastructure and facilities

- Streets
- Fire
- Parks
- Sidewalks & Trails

STEP 2: Priority of Investment

Offers considerations for prioritizing projects by

- Highest need
- Existing levels of service
- Greatest effect of potential projects
- Physical constraints

#### **EXAMPLES of Prioritization Criteria**

# STREET WIDENINGS



- Pavement Condition Index Rating
- Number of Work Orders
- Repair Cost per Lane Mile
- Average Daily Trips
- Maintenance History
- Accident Severity

#### STREET RESURFACINGS



- Average Daily Trips
- Accident Severity
- Development
   Responsiveness
   (planned and
   anticipated growth)

#### **SIDEWALKS**



- Responsive Populations
- Connectivity to Schools, Parks, Bus Stops, Existing Sidewalks, etc.
- Network Impact
- Neighborhood & Urban Commercial Revitalization

# Planning Commission Review

- Requirement in Oklahoma State
   Statutes and Oklahoma City
   Municipal Code for Planning
   Commission to review capital
   improvements for conformance with
   the City's comprehensive plan
- Study sessions in April & May
- Recommended approval to City Council on May 25



## **Planning Commissioner Comments**



John Yoeckel, At Large Current Chair

"I've been involved in different aspects of plan updates and committees since 1990 for 27 years. This is the first time I have ever gone through a plan conformance review to tie what was going on in the CIP plan with the comp plan."

"I saw real cooperation among departments working together trying to solve common issues - identify the issues that were really important that could be dealt with. It's a remarkable difference from 1990 to today."

## **Planning Commissioner Comments**



Janis Powers, Ward 2 Incoming Chair

"As we go forward with planokc and now in this process, we are learning an awful lot about how to better reach out to people for information and to get more feedback.

Also, both the technology and the tools for how to get that input have been developing and improving. I think that's so important for people to have that buy-in.

## **Planning Commissioner Comments**



**Bob Bright, Ward 6** 

"This particular plan for where the money is going to go and what it's going be spent for was an extraordinary revelation of how far this city has come. It's listening to the folks who live here about what they want in the city. It's a marvelous, marvelous step for the city."

## 2017 BOND PROGRAM





16 mills Millage Rate:

· Term: 10 years

Total package: \$967.4 M











Oklahoma City Bond Program 2017

## **2017 Bond Propositions**

- Streets and Sidewalks
- Bridges
- Traffic Control Systems
- Drainage Control Systems
- Parks and Recreational Facilities
- Libraries
- Downtown City Arena
- Civic Center Complex
- City Maintenance Facilities Complex
- Transit
- Economic and Community Development
- Fire
- Police











# STREETS AND SIDEWALKS

\$ 490,560,000

Residential Resurfacing

Widening

**Arterial Resurfacing** 

Street Enhancements

Sidewalks

# Residential Street Resurfacing

#### **PROJECTS**

• 23

#### FUNDING

- \$139 M
- \$71.3 M Unlisted All Sections

#### **HIGHLIGHTS**

 Based on highest traffic volumes, number of work orders, repair cost per lane mile and worst pavement condition



# Arterial Street Resurfacing

#### **PROJECTS**


• 156

#### **FUNDING**

• \$155 M

#### **HIGHLIGHTS**

 Based on highest traffic volumes, number of work orders, repair cost per lane mile and worst pavement condition



## **Street Widening**

#### **PROJECTS**

• 17

#### **FUNDING**

• \$77.2 M

#### **HIGHLIGHTS**

Majority address capacity issues in southwest OKC



# Street Enhancements

#### **PROJECTS**


16

#### **FUNDING**

• \$29.3 M

#### **HIGHLIGHTS**

- Provides streetscapes and bicycle infrastructure supporting commercial districts, area plans
- Includes priority bicycle facilities identified in draft Pedestrian-Bicycle plan (bikewalkokc)



### **Sidewalks**

#### **PROJECTS**

• 20

#### **FUNDING**

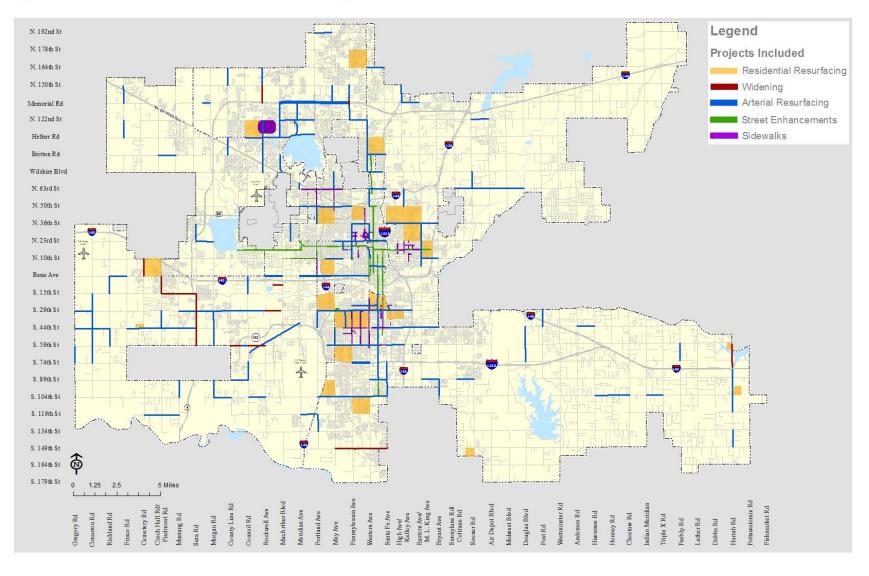
• \$18.7 M

#### **HIGHLIGHTS**

- Connects neighborhoods to 42 schools,70 parks, 551 bus stops, and 12 commercial districts
- Includes "Pedestrian Priority Areas" identified in draft Pedestrian-Bicycle plan (bikewalkokc)



### **Streets and Sidewalks**



# BRIDGES

\$ 26,795,000

# Bridges

#### **PROJECTS**


14

#### **FUNDING**

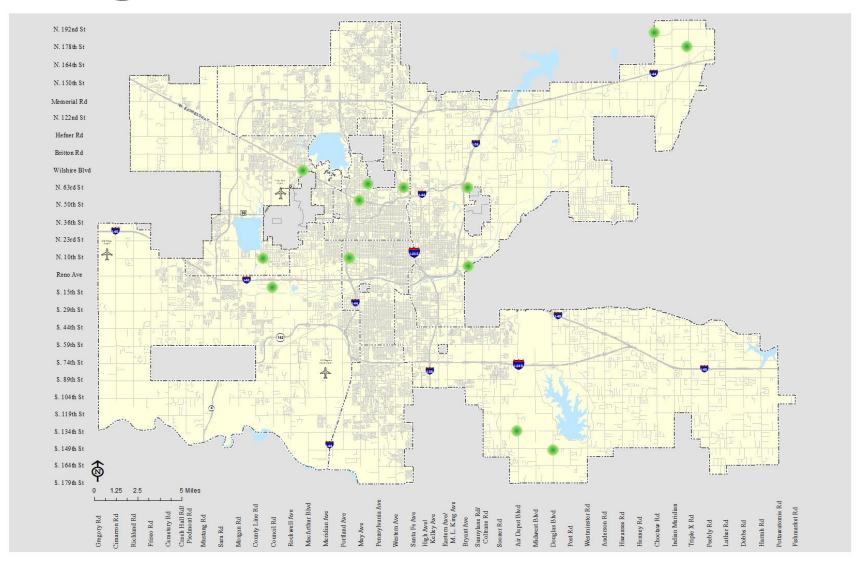
• \$26.8 M

#### HIGHLIGHTS

 Includes replacement, reconstruction, rehabilitation and repair



# **Bridges**



# TRAFFIC CONTROL

\$ 27,585,000

### **Traffic Control**

#### **PROJECTS**

• 20

#### **FUNDING**

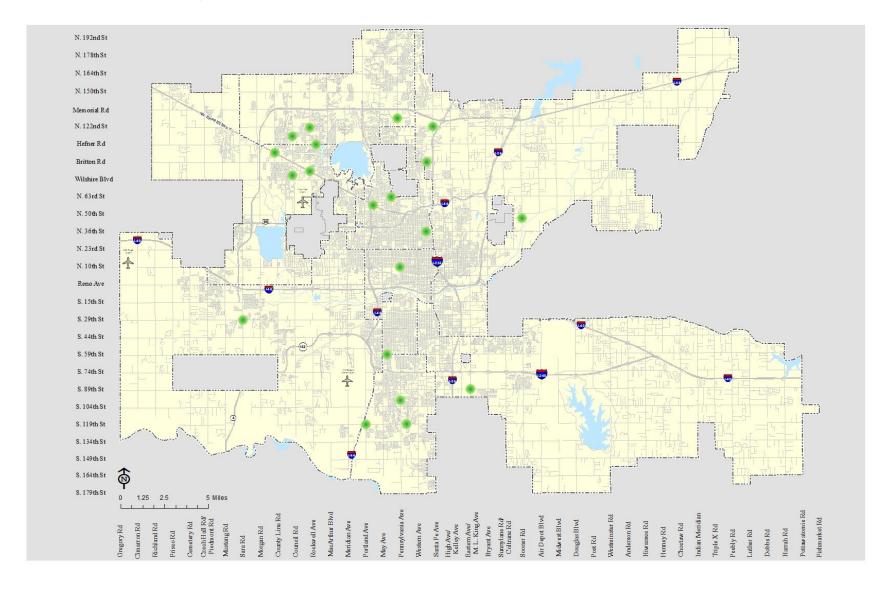
• \$27.6 M

#### HIGHLIGHTS

• Includes new or improved signals, signs and devices at intersections



## **Traffic Control**



# DRAINAGE CONTROL

\$ 62,170,000

# **Drainage Control**

#### **PROJECTS**

- 17 Drainage Control
- 4 Stormwater Quality Control

#### **FUNDING**

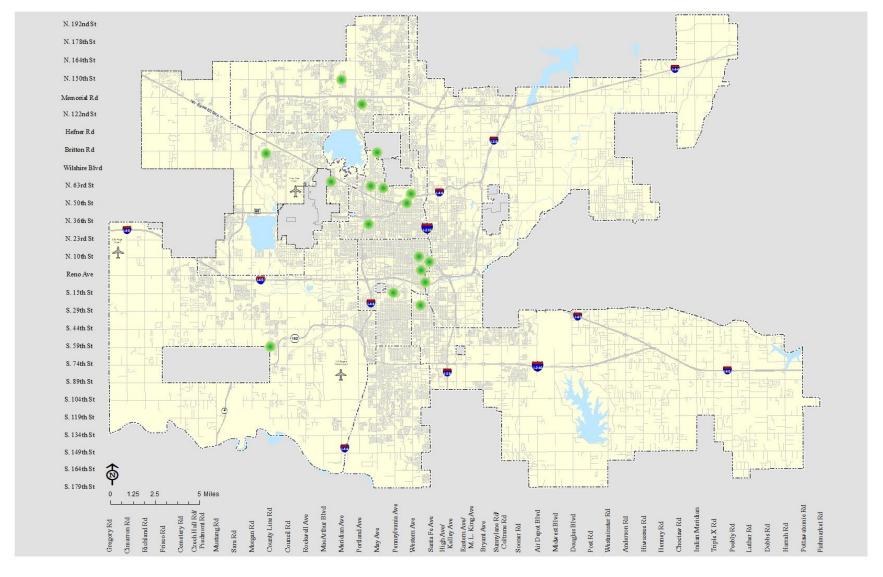
- \$42.1 M for Drainage
- \$14.2 M for Stormwater
- \$5.8 Unlisted All Sections

#### **HIGHLIGHTS**

Based on flood data and costs



# **Drainage Control**



# PARKS AND RECREATION

\$ 137,720,000

Improve Existing Parks and Facilities

New Parks, Parklands and Facilities

**Public Golf Facilities** 

**Trails** 

**New Trails** 

# Parks and Recreation

### **PROJECTS**

- 19 Park Improvements
- 5 Trails

### **FUNDING**

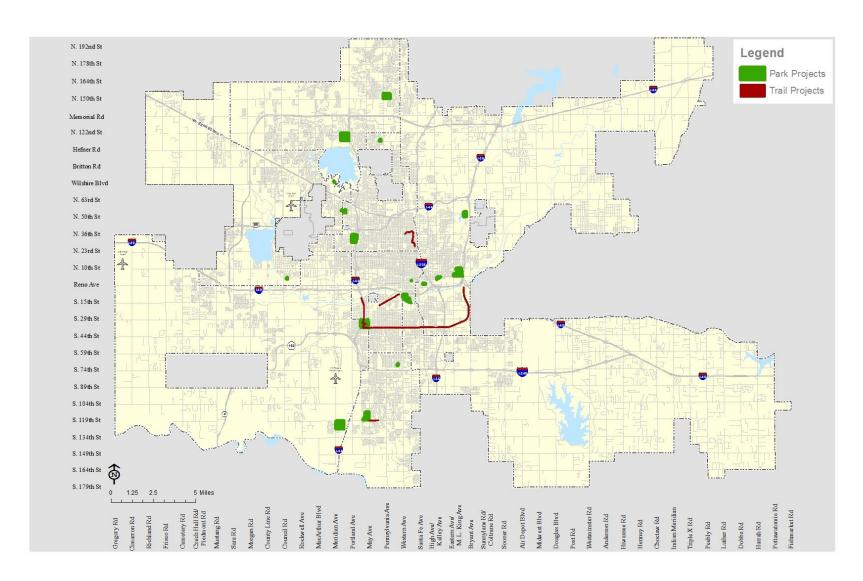
- \$15 M for Park Improvements
- \$72.7 M for New Parks
- \$28 M for Golf Facilities
- \$8.4 M for Trails
- \$13.6 M Unlisted

### **HIGHLIGHTS**

 New and improved facilities responding to population growth and public desires



# **Parks and Recreation**



# LIBRARIES

\$ 23,910,000

# Libraries

## **PROJECTS**

• 4

## **FUNDING**

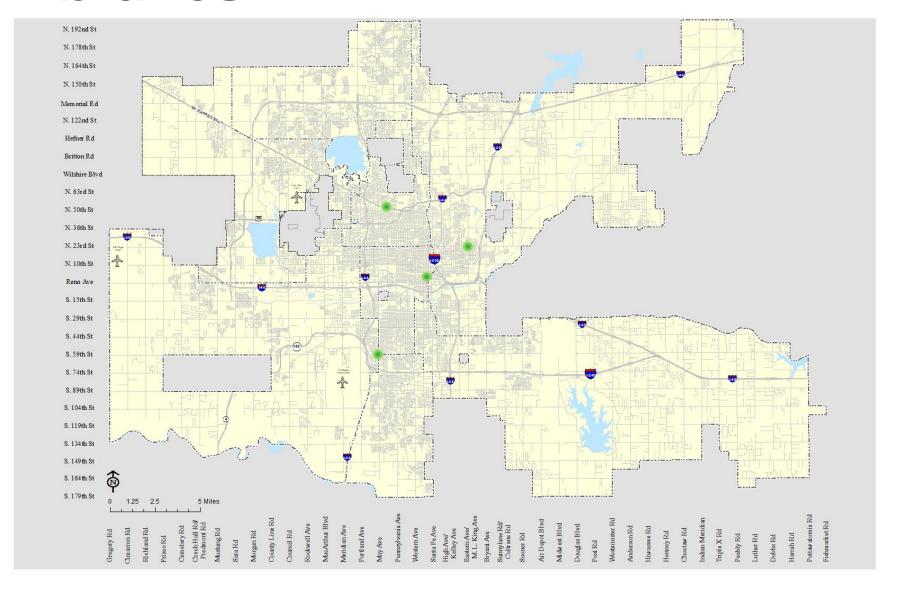
• \$23.9 M

## **HIGHLIGHTS**

 Includes improvements to several existing libraries



# Libraries



# DOWNTOWN CITY ARENA

\$8,865,000

# Downtown City Arena

### **PROJECTS**

• 1

## **FUNDING**

• \$8.8 M

### **HIGHLIGHTS**

 Includes Phase 1 improvements



# CIVIC CENTER COMPLEX

\$ 20,185,000

# Civic Center Complex

# PROJECTS

• 2

### **FUNDING**

• \$20.1 M

### **HIGHLIGHTS**

 Includes improvements to Civic Center and downtown civic buildings



# CITY MAINTENANCE FACILITIES COMPLEX

\$ 13,085,000

# City Maintenance Facilities Complex

### **PROJECTS**

• 6

### **FUNDING**

• \$13.1 M

### **HIGHLIGHTS**

 Expand, improve, construct, equip and furnish City buildings and the Central Maintenance Facility



# **TRANSIT**

\$ 20,395,000

Public Transit Buses
Bus Stop Improvements

# **Transit**

## **PROJECTS**

• 3

# **FUNDING**

• \$20.4 M

## **HIGHLIGHTS**

 Includes replacement buses, route-side amenities and fleet expansion



# ECONOMIC AND COMMUNITY DEVELOPMENT

\$60,000,000

# Economic and Community Development

### **FUNDING**

• \$60 M

### **HIGHLIGHTS**

Provides incentives for job creation and affordable housing



# FIRE

\$ 45,350,000

New Fire Training Facility
New Fire Stations

# **Fire**

### **PROJECTS**

• 5

## **FUNDING**

• \$45.3 M

### **HIGHLIGHTS**

 Shares cost with Police for new Police/Fire Training Center, and several fire station improvements



# POLICE

\$ 30,840,000

New Police Training Facility
Aviation Facility

# **Police**

### **PROJECTS**

• 3

### **FUNDING**

• \$30.8 M

### **HIGHLIGHTS**

 Shares cost with Fire for new Police/Fire Training Center, and improvements to Briefing Station



# **Project List**

RESOLUTION APPROVING ON A PRELIMINARY BASIS PROPOSITIONS AND PROJECTS FOR A CITYUDE GENERAL OBLIGATION BOND ELECTION AND DIRECTING THE PREPARATION OF ELECTION AND CONNECTING THE MAYOR AND COUNCIL.

WHEREAS, the Mayor and Council consider it advisable to cause the necessary WHEREAS, the Mayor and Council consider it advisable to cause the necessary documents to be prepared calling a citywide general obligation bond election to be held on September 12, 2017 ("Election Documents"), and in furtherance thereof, the City Manager, his staff, the Office of Municipal Counselor and Bond Counsel have prepared the following prepared into advances of the prepared the following sentences of the prepared to the prepared to the prepared to the prepared to the following prepared to the prepared to the prepared to the following sentences of the prepared to the following to the prepared to the prepared

NOW, THEREFORE, BE IT RESOLVED by the Mayor and Council that (i) the following Propositions of Projects are approach on a preliminary basis, and (ii) the City Manager, the Office of Municipal Counselor and Bond Council referred to further role and Langaer, the Office of Municipal Counselor and Projects and to prepare the Election Decements and Veryor the Manager, the Propositions and Projects and to prepare the Manager of the Propositions and Projects and to prepare the Manager of the Proposition and Projects and to Project and Council to June 13, 2017 and Inal adoption on June 20, 2017, to wif:

### PROPOSITION NO. 1

### (STREETS)

Shall The City of Oklahoma City, State of Oklahoma, incur an indebtedness by issuing registered bonds in the sum of Four Hundred Ninety Million Five Hundred Srity Thousand Dollars (5490, 560,000) to provide funds from the purpose of constructing, reconstructing, improving, and repairing streets, including side-values and street enhancement improvements, along with street enhancement and enterprovements, and the state of the funds and the state of the state of the state of the funds and the state of the sta Shall The City of Oklahoma City, State of Oklahoma, incur an indebtedness by

The specific projects for which the proceeds of the aforesaid bonds shall be expended, which may be accomplished through participation with other governmental agencies and others and which may be accomplished in phases, and the dollar amounts for each project shall be as follows:

### PROJECT DESCRIPTION:

A. Resurfacing, repair, rehabilitation, and/or improvements of residential streets located in the areas bounded by the following described streets, or as otherwise identified below, which may include related engineering, traffic enteroid signals, signs, mark-usin may include related engineering, traffic sighting, technology improvements, conduit and insprovements, legisting, technology improvements, rainage, intersection improvements is decived. The property of the provided in the property of the prope relocation, to wit:

5.24.17-2.1

Turtle Lake and Turtle Lake 2 Additions

ng Addition

nd by N Cemetery Rd, N Czech Hall Rd, W Reno Ave and 59th, Harrah Rd, Katy St, and Old Town St.

I-44. SW 89th and SW 104th St.

insylvania, Western, 164th and 178th St. inta Fe Ave, N Kelley Ave, NW 50th St. and NW 36th St. ev Ave. MLK, NE 23rd St., and NE 36th St. ern, Pennsylvania, SW 44th and SW 29th St

Pennsylvania, SW 29th and SW 44th St.

Ivania, Western, SW 119th and SW 104th NE 23rd, MLK and I-35 II, Council, NW 122nd and Hefner Rd Broadway, Britton, and Hefner Rd n. SW 29th, Shields and Oklahoma River enneylvania SW 59th and L-240

land, SW 29th, and SW 15th

Ave to S MacArthur Blvd Rd to Hwy 152

W 59th St. to S Pennsylvania Ave city limits Peniel Ave

e, Martin Luther King Blvd, NE 36th St., and NE

the following streets, which may include related signals, signs, markings, devices, conduit and ghting, technology improvements, drainage, sidewalk repair and installation, right-of-way landscaping and related irrigation systems, to

Pennsylvania, NW Expwy and Classen Blvd.

W Reno, N May and NW 10th St. Santa Fe. SF. Grand and SF. 29th St. 0th, I-44, May and Hefner Parkway \$1.110.000

SW 149th St. from S Pennsylvania Ave to S Western Ave	\$4,950,000
SW 15th St. from Czech Hall Rd to Mustang Rd SW 149th St. from S. W.	\$4,950,000
SW 149th St. from S Western Ave to S Santa Fe Ave Sara Rd from SW 29th St to SW 44th St.	\$3,000,000
SW 15th St. from Mustang Rd to John Kilpatrick Turnpike	\$4,400,000
SW 59th St. from S Council Rd to S Rockwell Ave	\$4,400,000
Czech Hall Rd from Reno Ave to SW 15th St.	\$4,950,000
Sara Rd from SW 15th St. to SW 29th St.	\$4,950,000
N Cemetery Rd from W Reno Ave to NW 10th St.	\$7,425,000
Intersection of N Pennsylvania Ave and W Memorial Rd N Rockwell Ave from W Memorial Rd to NW 150th St.	\$4,950,000
	\$745,000
	\$4,400,000
<ol> <li>Reconstruction, construction, repair, resurfacing, and/or improvement ingineering, traffic control signals, signs, devices, markings, conduit and ingrovements, street lighting, technology improvements, drainage.</li> </ol>	

intersection improvements, sidewalk repair and installation, right-of-way acquisition, utility relocation, street furniture, landscaping and related

N Rockwell Ave from W Wilshire Blvd to W Britton Rd	
SW 29th St. from Western Ave to Pennsylvania Ave	\$1,320,000
SW 59th St. from S May Ave to S Pennsylvania Ave	\$1,345,000
SW 59th St. from S Pennsylvania Ave to S Western Ave	\$1,305,000
SW 29th St. from Western Ave to Shields Blvd	\$1,320,000
SW 104th St. from S Western Ave to S Santa Fe Ave	\$1,570,000
NW 50th St. from N May Ave to N Pennsylvania Ave	\$1,335,000
S Council Rd from SW 8th St. to W Reno Ave	\$555,000
NW 36th St. from N Pennsylvania Ave to N Western Ave	\$1,305,000
W Hefner Rd from N MacArthur Blvd to N Meridian Ave	\$1,335,000
N Pennsylvania Ave from NW 23rd St. to NW 36th St.	\$540,000
N Pennsylvania Ave from NW 122nd St. to Nemorial Rd	\$1,320,000
Str. of a St. from S Western Ave to S Sent- P. 1	\$1,265,000
NW 23rd St. from N Pennsylvania Ave to N Western Ave	\$1,320,000
N Pennsylvania Ave from NW 10th St. to NW 23rd St.	\$1,320,000
N MacArthur Blvd from W Wilshire Blvd to W Britton Rd	\$1,320,000
Rockwell Ave between Britton Rd & Hefner Rd	\$1,345,000
NE 63rd St. from N Midwest Blvd to N Douglas Blvd	\$550,000
Si yant Ave from SE 89th St. to SE 104th St.	\$550,000
W Hefner Rd from N Rockwell Ave to N MacArthur Blvd	\$540,000
MacArthur Blvd	\$1,320,000

5.24.17-2.1

# SALES TAX EXTENSION

# Sales Tax Extension Proposal

- MAPS 3 penny sales tax expires in December 31, 2017
- 3/4 cent Temporary (27 months) sales tax for capital improvements to fund safer, more complete transportation network
- 1/4 cent to support City operations
  - fire services
  - police services
  - other general City operations



# **Sales Tax Initiative**



Penny Sales Tax	Allocation	Revenue
Dedicated to Operations	1/4 cent	Estimated \$26 M
		per year
Dedicated for Capital Projects	3/4 cent	\$180 M

- Includes a continuing portion of the penny (1/4 cent) to be dedicated to operations permanently
- Temporary sales tax extension (3/4 cent) for projects
- Separate votes required

# **Capital Projects**

- Capital sales tax projects provide opportunities
  - address the highest priority of our citizens
  - enhance the work accomplished in the Bond program
  - implement existing plans
- Information from the public engagement process will inform the decision making
- Citizen Advisory Committee will provide guidance on the implementation of the program

# Council Intent for Capital Projects

Build a more complete transportation network to get people where they need to go safely

Street Resurfacing \$126 million

Streetscapes \$18 million

Sidewalks \$18 million

Trails \$9 million

Bike Infrastructure \$9 million

Other projects as funds are available



# Council Intent for Operations Support

- Police services
  - Restore 48 frozen positions
  - Add positions to address staffing study
- Fire services
  - Restore 21 frozen positions to staff new SE station in 2007 bond program
  - Restore 15 positions to staff Engine 51
  - Add 21 positions to staff new SW station in 2007 bond program
- Other general City services
  - Address services reduced in budget cuts
  - City and service needs continue to grow

# Agenda Items

- GO Bond Resolution
- GOLT Policy
- 5 items for each sales tax proposal
  - Ordinance to establish the sales tax
  - Resolution I to authorize special election proclamation
  - Special election proclamation
  - Resolution II notifying the election board
  - Resolution of the Council's intent

# **Next Steps**

- June 13
  - City Council: Public hearing of agenda items
- June 20
  - City Council final hearing of agenda items and call for September 12, 2017 election
- September 12
  - Special election