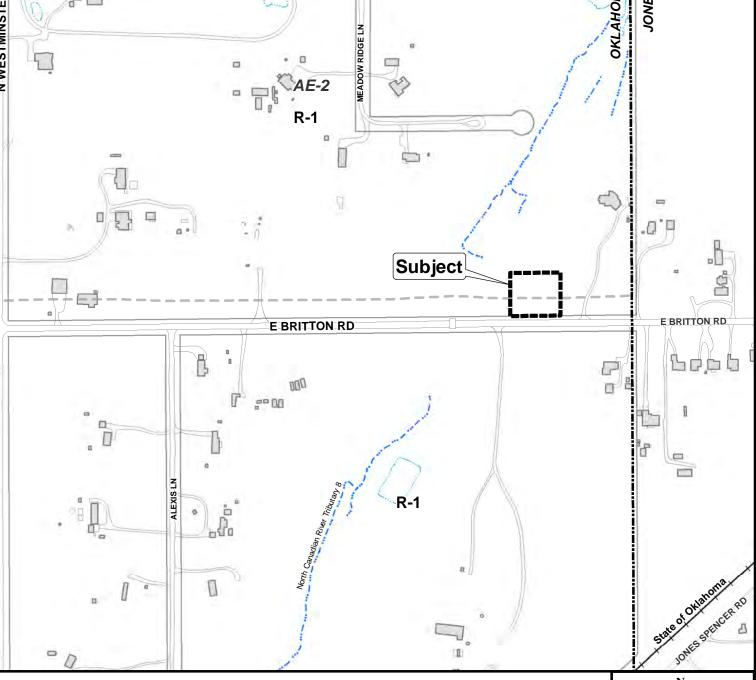
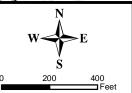
Case No: SPUD-1688
Applicant: Don E. Grigsby and Lisa L. Grigsby
Existing Zoning: R-1 / AE-2 Location: 11405 E. Britton Rd.





Simplified Planned Unit Development



THE CITY OF OKLAHOMA CITY SIMPLIFIED PLANNED UNIT DEVELOPMENT

SPUD-___

MASTER DESIGN STATEMENT FOR

11405 E. Britton Rd.

October 24, 2024

PREPARED BY:

WILLIAMS, BOX, FORSHEE & BULLARD P.C. David Box
Kaitlyn Turner
522 Colcord Drive
Oklahoma City, OK 73102
405-232-0080 Phone
405-236-5814 Fax
dmbox@wbfblaw.com
kturner@wbfblaw.com

SPUD- MASTER DESIGN STATEMENT

This document serves as the Master Design Statement and fulfills the ordinance requirements for the Simplified Planned Unit Development (Chapter 59, Section 14150.B of the Oklahoma City Municipal Code, 2020, as amended).

I. Special Development Regulations:

The following Special Development Regulations and/or limitations are placed upon the development of the Simplified Planned Unit Development. Planning and zoning regulations will be those that are in effect at the time of development of this Simplified Planned Unit Development; provided, however, that the density and or intensity of the SPUD shall not be increased. Development is when a permit is issued for any construction or addition to any structure on a development tract. Certain zoning districts are referred to as a part of the Special Development Regulations of this Simplified Planned Unit Development. For purposes of interpretation of these Special Development Regulations, the operative and controlling language and regulations of such zoning districts shall be the language and regulations applicable to the referenced zoning districts as contained in the City of Oklahoma City's Planning and Zoning Code as such exists at the time of development of this Simplified Planned Unit Development. In the event of conflict between provisions of this SPUD and any of the provisions of the Oklahoma City Municipal Code, as amended ("Code"), in effect at the time a permit is applied for with respect to any lot, block, tract and/or parcel of land subject to this SPUD, the provisions of the Code shall prevail and be controlling; provided however, that in the event of a conflict between the Special Use and Development Regulations specifically negotiated as a part of this SPUD and the provisions of the Code in effect at the time a permit is applied for with respect to any lot, block, tract and/or parcel of land subject to this SPUD, such Special Use and Development Regulations of this SPUD shall prevail and be controlling.

1. This site will be developed in accordance with the regulation of the **R-1 Single Family District** (OKC Zoning Ordinance, 2020, as amended), except that the following restrictions will apply:

In addition to all uses units within the R-1 District, the following use(s) will also be permitted on this site:

8300.8	Animal Sales and Services: Grooming
8300.10	Animal Sales and Services: Kennels and Veterinary, General
8300.11	Animal Sales and Services: Kennels and Veterinary, Restricted

2. Maximum Building Height:

The maximum building height shall be in accordance with the base zoning district.

3. Maximum Building Size:

The maximum building size shall be in accordance with the base zoning district.

4. Maximum Number of Buildings:

The maximum number of buildings shall be in accordance with the base zoning district.

5. Building Setback Lines:

Building setback lines shall be in accordance with the base zoning district.

6. Sight-Proof Screening:

A 6-foot chain link fence with privacy screen shall be permitted within this SPUD.

7. Landscaping:

The subject parcel shall meet all requirements of the City of Oklahoma City's Landscaping Ordinance in place at the time of development.

8. Signs:

8.1 Freestanding On-Premise Signs

Freestanding signs will be in accordance with the base zoning district regulations.

8.2 Attached Signs

Attached signs will be in accordance with the base zoning district regulations.

8.3 Off-Premise Signs

Non-accessory signs will be prohibited.

8.4 Electronic Message Display Signs

Electronic Message Display signs will be prohibited.

9. Access:

Access may be taken from E. Britton Rd.

10. Sidewalks:

Sidewalks shall not be required within this SPUD.

II. Other Development Regulations:

1. Architecture:

Exterior building wall finish on all main structures, exclusive of windows and doors, shall consist of a minimum 70% brick veneer, rock or stone masonry, architectural metal, stucco, and cementitious siding (including, but not limited to, the brand commonly known as James Hardie). No more than 30% EIFS (Exterior Insulation Finish System) shall be permitted. Exposed concrete block buildings shall not be permitted.

2. Open Space:

N/A.

3. Street Improvements:

N/A.

4. Site Lighting:

The site lighting in this SPUD shall be in accordance with Chapter 59, Article XII, Section 59-12350 of the Oklahoma City Municipal Code, 2020, as amended.

5. Dumpsters:

Dumpsters shall be located within an area screened by a fence or masonry wall of sufficient height that screens the dumpster from public streets and residences and shall be placed no closer than 50 feet from all property lines adjacent to residential zoning district or use.

Trash collection facilities in this SPUD shall be in accordance with Chapter 49 of the Oklahoma City Municipal Code, 2020, as amended.

6. Parking:

The design and number of all parking facilities in this SPUD shall be in accordance with Chapter 59, Article X of the Oklahoma City Municipal Code, 2020, as amended, except that there shall be a minimum of four (4) parking spaces.

7. Maintenance:

Maintenance of the common areas in the development shall be the responsibility of the property owner or Property Owners Association. No structures, storage of material, grading, fill, or other obstructions, including fences, either temporary or permanent, that shall cause a blockage of flow or an adverse effect on the functioning of the storm water facility, shall be placed within the common areas intended for the use of conveyance of storm water, and/or drainage easements shown. Certain amenities such as, but not limited to, walks, benches, piers, and docks, shall be permitted if installed in a manner to meet the requirements specified above.

8. Drainage:

Development of this parcel will comply with Chapter 16 of the Oklahoma City Municipal Code, 2020, as amended.

III. Supporting Documents

Exhibit A: Legal Description
Exhibit B: Conceptual Site Plan

Exhibit A LEGAL DESCRIPTION

11405 E Britton Road City of Oklahoma City, Oklahoma County, Oklahoma

October 19, 2024

A tract of land lying in the Southwest Quarter (SW/4) of Section 29, Township 13 North, Range 1 West of the Indian Meridian, Oklahoma City, Oklahoma County, Oklahoma, more particularly described as follows:

COMMENCING at the Southwest corner of said Southwest Quarter (SW/4);

THENCE North 89°26'48" East, along the South line of said Southwest Quarter (SW/4), a distance of 2128.58 feet to the **POINT OF BEGINNING**;

THENCE North 00°04'54" East a distance of 208.72 feet;

THENCE North 89°26'48" East a distance of 208.71 feet;

THENCE South 00°04'54" West, a distance of 208.72 feet;

THENCE South 89°26'48" West, along the South line of said Southwest Quarter (SW/4), a distance of 208.71 feet to the **POINT OF BEGINNING**:

Said tract of land containing 43,558 square feet or 1.0000 acres, more or less.

The basis of bearing for the above-described tract of land is the South line of said Southwest Quarter (SW/4) having a bearing of North 89°26'48" East.

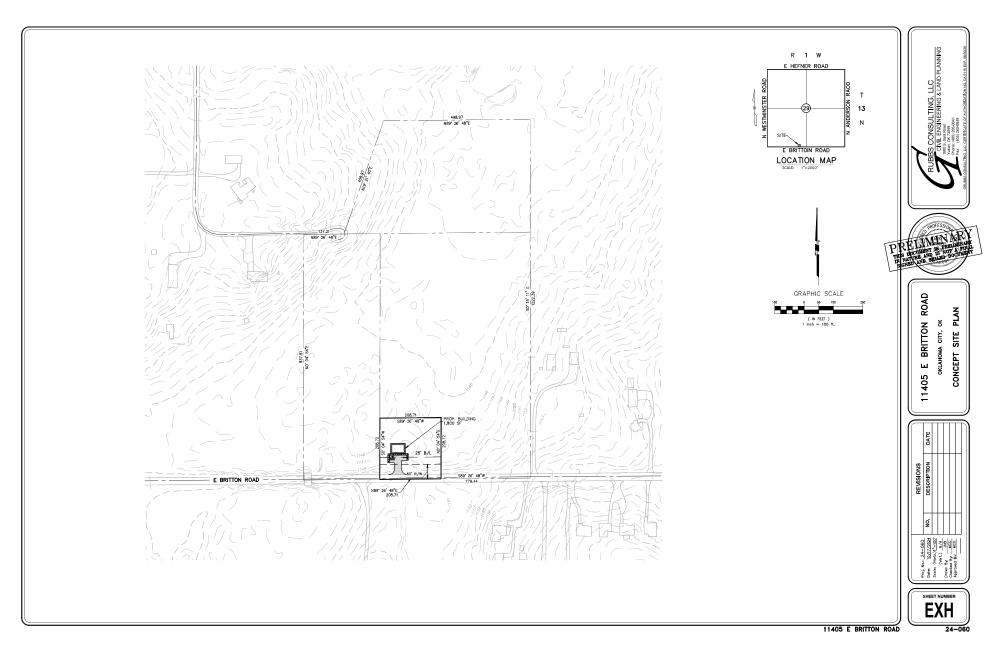


Exhibit B